



## **Agenda**

- **★ Ventura County Sheriff's Emergency Services**
- **\*** Hazards
- **\*** Emergency Notifications
- **\*** Evacuations
- New Technology
- Ready Ventura County



## Ventura County Sheriff Emergency Services

#### **Our Mission:**

- To protect life, property, and the environment
- Support first responders from Emergency Operations Center
- Coordinate local, state and federal resources for response and recovery

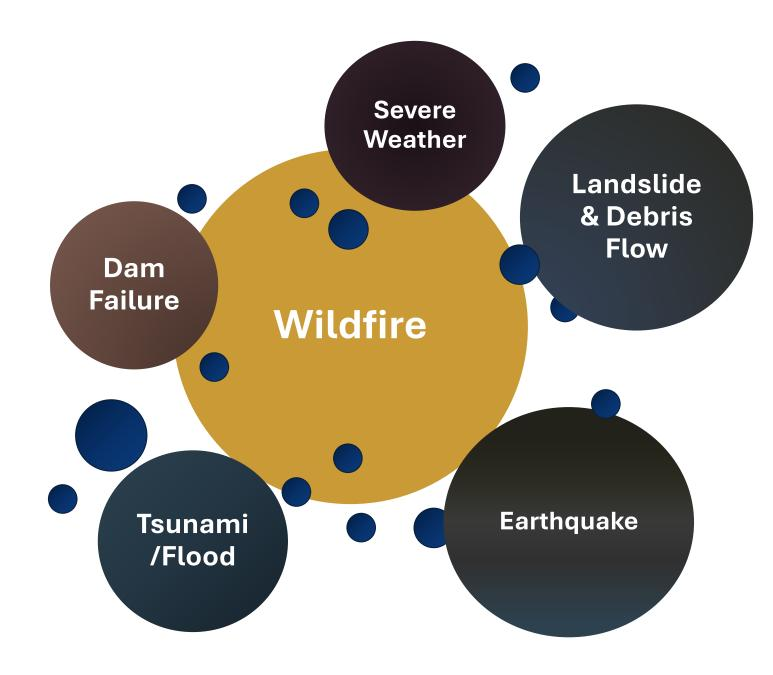
#### Who We Are:

- Full-time & Part-Time Emergency Managers
- Backgrounds in fire, law, medical, county planning, finance, technology, event planning and more



## **Local Hazards**

- ReadyVenturaCounty.org
  - Local Hazard Profiles
  - Personalized Perspective
    - **☀** Interactive Hazard Map
  - **☀** Individual Preparedness Plan





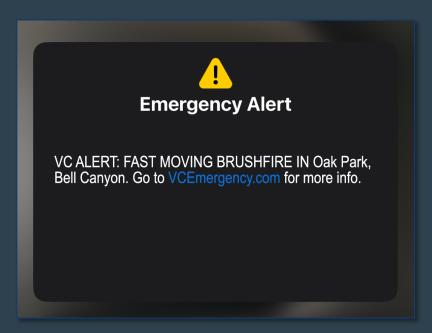
# **Emergency Notifications**





#### County Map, California Kern Ballinger Vista Mt. Pinos Chuchapate 8831 ft. A Ozena Halfmoon Los Angeles Dutchman (33) Los Padres Santa Barbara **National Forest** Beaver Condor (((**(**))) Pine Mtn. Sanctuary 7510 ft. Thomas Lake Aguinas Piru Ojai Meiners Fillmore Piru Mira Monte Oak View Santa Casitas Springs 7101 Paula VENTURA Moorpark Emma Wood St. Beach Somis Somis Simi Valley (118) PACIFIC Camarillo San Buenaventura S.B. **OCEAN** ((e))and Oxnard Lutheran Univ. McGrath St. Beach (101) La Jolla Pk. Port Hueneme () Casa 1567 ft. Conejo Naval Base Ventura County 10 mi Pt. Mugu S.P. 10 km Copyright © 2011 Compare Infobase Limited

## Wireless Emergency Alert



- Sent for urgency via wireless message
- May be first notification in severe conditions
- Provides basic information and resources
- No registration required
- Delivered to all within cell tower range
- Drawback = Bleed over potential





#### **Contacts**

- Opt in at vcalert.org
- **⋄** 911 database
- \* Residential wireless
- Duplicates welcome

#### Messaging

- Life safety yours & theirs
- **☀** Pre-recorded by hazard
- Bilingual English/Spanish
- \* Custom & Pre-plan maps

#### **Methods**

- \* Phone call
- \* Text
- \* Email
- **\*** TTY/Fax

## **Evacuation Terminology**

#### **Evacuation Order**

- ★ There is an IMMEDIATE THREAT ★ to life.
- ★ An Order means to LEAVE NOW. ★
- \* The area is closed to public access.

#### **Evacuation Warning**

- There is a POTENTIAL THREAT to \* lives and/or property.
- Individuals who require additional time to evacuate should LEAVE NOW.

#### **Shelter in Place**

- GO INDOORS and remain there. Shut and lock all doors and windows.
- Prepare to STAY PUT until further notice from public safety.

IFF

Incident

Instruction

Initiate



VENTURA COUNTY SHERIFF
Emergency Services

### **Time Factors**

Situational Awareness: Time to size up

**Location of Hazard: Evaluate potential impacts** 

**Coordination: Law/Fire/Cities/Jurisdictions** 

**Technology: Time to launch website/alerts** 

**Evacuations: Limited exits, traffic, road closures** 

Bottom Line - Don't wait.! If it looks and feels dangerous...LEAVE!







#### **Information Resources**

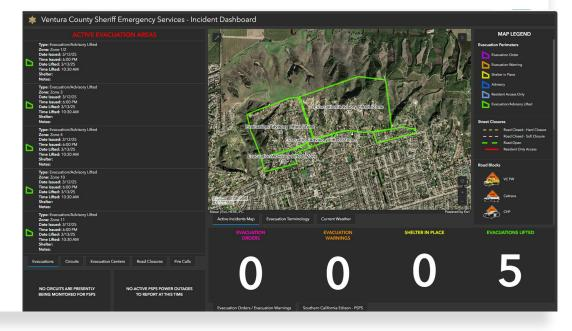
- VCEmergency.com
  - Verified Incident Information
  - **☀ Incident Dashboard/Map**
- Official Social Media Channels
  - **★** Facebook: Ventura County Sheriff's Office
  - Instagram: vcsheriff
  - **X:** @venturasheriff



#### **Active Incidents**







## **Competing Sources**

#### **Watch Duty App**

- Radio traffic as interpreted by off duty/volunteers
- Imported fire perimeter from FIRIS
- Tied into VCEmergency Dashboard Map
- Their source: VCEmergency.com

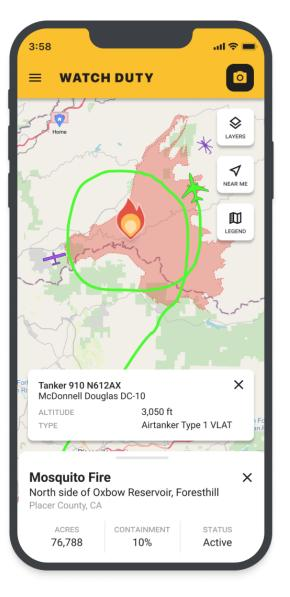
#### Scanners

- Radio traffic as interpreted by individuals
- No access to tactical channels

Official source for information is







## **New Technology**

## FIRIS





# Ready. Ventura County









## Stay Informed

- ★ Local Hazard Profiles
- Protective Measures
- Hazard ArcGIS Story Map
  - Map your location
  - **Confirm your risk**





## **Prepare for Disasters**



## **Make a Plan**

**ReadyVenturaCounty.org** 

## Make a Plan

- Build a Network
  - Access & Functional Needs
  - Who can help evacuate?
  - Who needs your help?
- Communications Plan
  - How will you find each other?
  - Plan for kids, older adults, pets

#### **Build a Kit**

- Plan for 3 days food/water
- Customize your kit
- Consider daily needs
- Dependent loved ones
- Pets
- Medications
- Keep it budget-friendly
- Dollar store items





## **Get Involved**

- **\*** Build community with collective capabilities
  - **★** Be a helper/find a helper
  - **★** Store extra supplies for others
  - Include others in your emergency plan
- Be an Influencer
  - Use your sphere of influence to encourage others to prepare
  - Make a difference
- Community Emergency Response Teams
  - Non-profit and Faith-based organizations

## Volunteer Opportunities







United Way of Ventura County













# **Questions?**

## Resources

Follow us on social media:

Facebook: Ventura County Sheriff's Office

Instagram: vcsheriff

X: @venturasheriff





